



Big Earth Observations and Artificial Intelligence for Food Security Monitoring

27th May 2021



Beyond – Center of EO Research and Satellite Remote Sensing



National Observatory of Athens – Institute of Astronomy, Astrophysics, Space Applications and Remote Sensing

#REGAINDataWeek

https://datalab.csd.auth.gr/regain









The team

Haris Kontoes

Research Director - Remote Sensing



Vassilis Sitokonstantinou

Research Associate - Artificial Intelligence



Alkiviadis Koukos

Research Associate -Big Data Engineer



Thanassis Drivas

Research Associate -Earth Observation Systems Engineer







The Big Picture

The demand for food is expected to increase significantly in the coming years

- Need for a balanced productivity and effective food security management **at large scales**
- Timely and detailed mapping of crops' extent and productivity assessment
 - Continuous area monitoring and large scale mapping, at the parcel level, through the processing of big satellite data of high spatial resolution.

The current food system is wasteful and needs to transform to a new, regenerative and restorative system.

 This work contributes to the environmental protection dimension of circular economy, exploiting big Earth data for the timely extraction of crop-specific knowledge at very large scales and high spatial resolution.

We produce

- Nationwide **paddy rice maps** in South Korea, based on which we estimate the **biomass and expected yield** at the field level.
- Challenges:
 - Manage big satellite data and scale for a nationwide application.
 - Cope with scarce labelled data to train supervised machine learning algorithms.
- Solutions
 - Distributed ML
 - Semi-supervised learning
 - High Performance Data Analytics





Copernicus 4 Food Security

- Food Security is really complex problem and comprises several different components
- The evolution of Earth Observation in terms of spectral, spatial and temporal resolution allows for the timely and effective monitoring of the land
- Sentinel missions High Resolution optical and radar imagery
 - 5 day revisit time
 - 10 and 20 m spatial resolution







Food Security in South Korea

The problem

Overproduction of rice

The impact

Large storage costs Underproduction of other major grains High dependence on imports







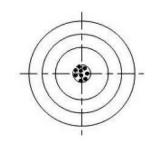
EO based Food Security monitoring

Challenges

- Large-scale application National and International scales
- Exhaustive monitoring (vs sample based statistics)
- High thematic accuracy to enable evidence-based decision making
- Open and re-useable tools
- Method transferability











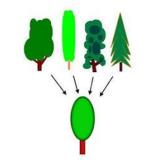
EO based Food Security monitoring

Requirements

- Big Data Management (TBs of data)
- Distributed processing
- Low dependence on ground truth information
- High generalization of machine learning modeling

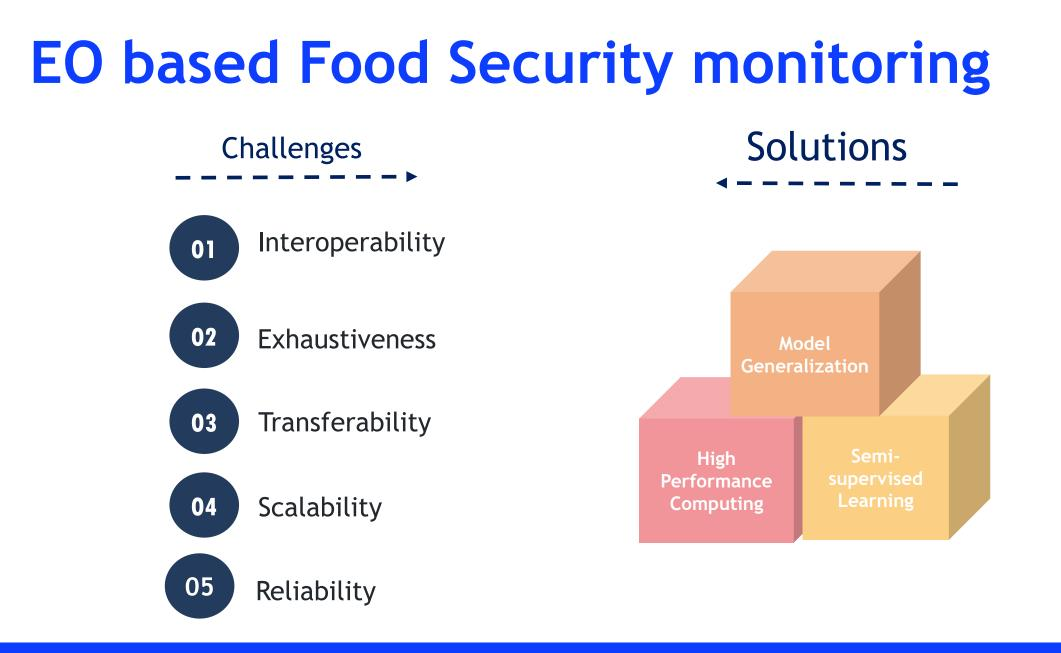








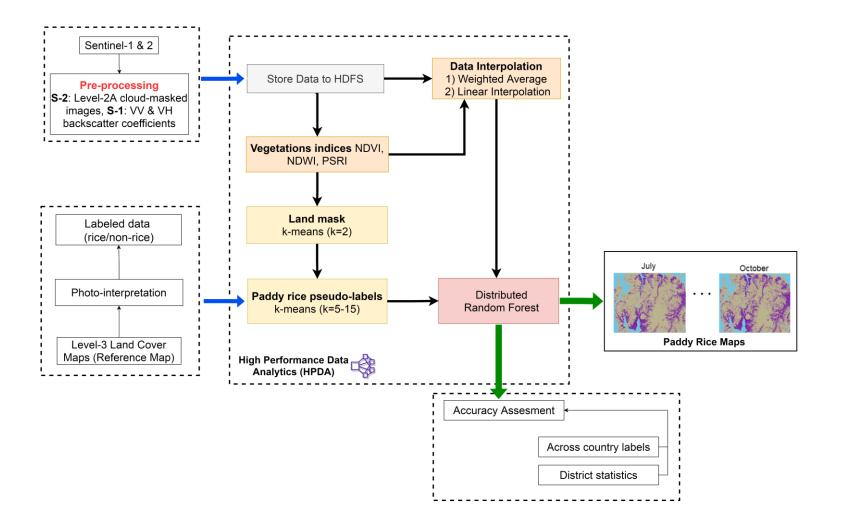








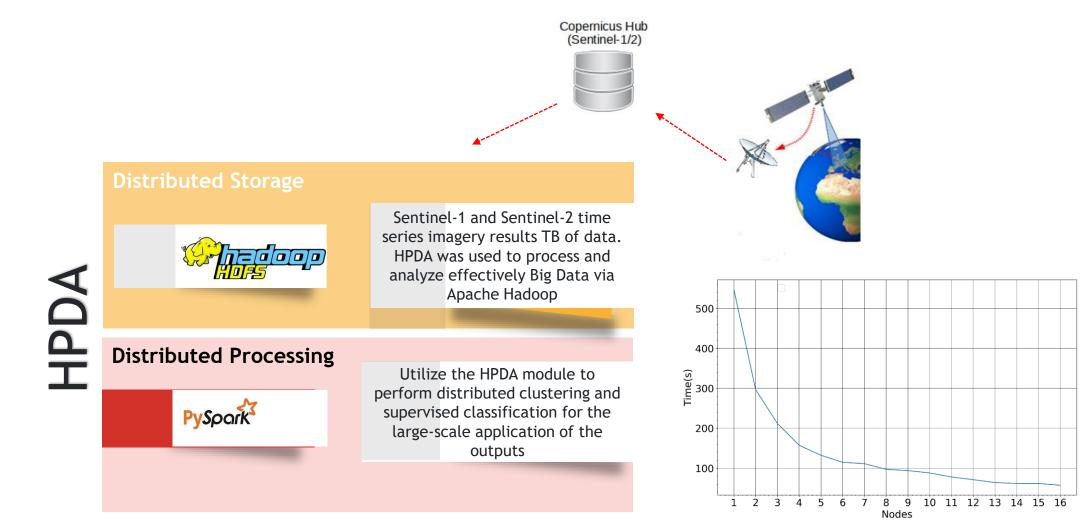








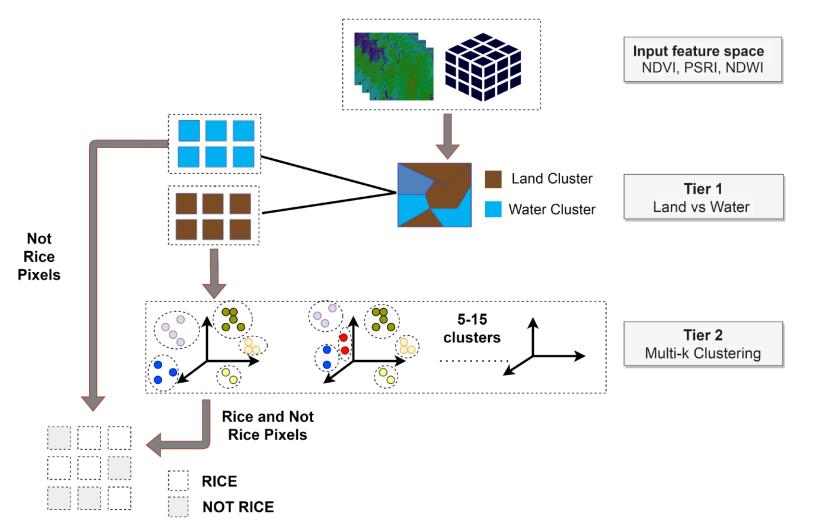
Big data management








Semi-supervised learning





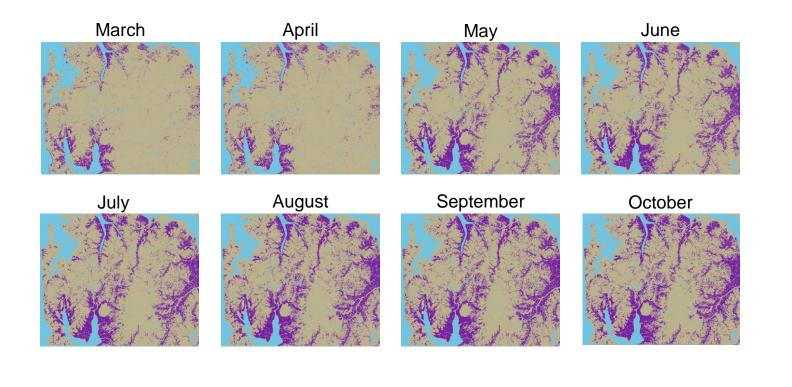








Paddy Rice Mapping








Rice Status Indicator











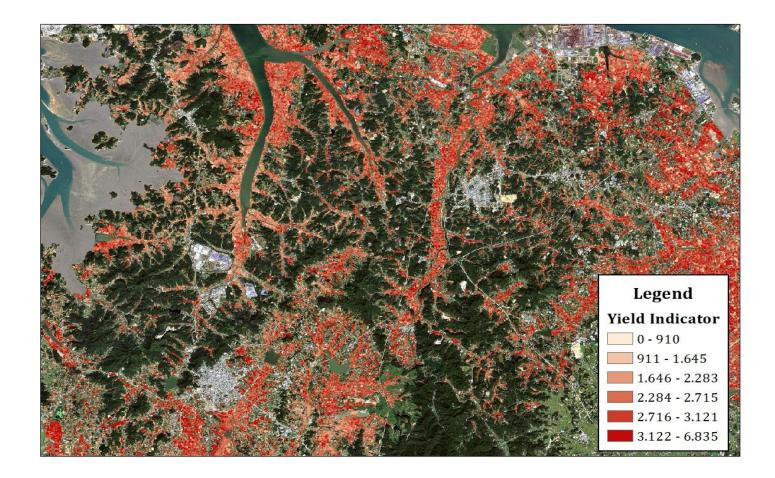
End of Season

Peak of Season

Start of Season



Yield Indicator







It is a capital mistake to theorize before one has data.

Sherlock Holmes













Thank you!



